

# India Meteorological Department (Ministry of Earth Sciences)

#### **BULLETIN NO. 14 (BOB/03/2022)**

TIME OF ISSUE: 1515 HOURS IST DATED: 09.05.2022

FROM: INDIA METEOROLOGICAL DEPARTMENT (FAX NO. 24643965/24699216/24623220)

TO: CONTROL ROOM, NDM, MINISTRY OF HOME AFFAIRS (FAX.NO. 23093750)

CONTROL ROOM NDMA (FAX.NO. 26701729)

**CABINET SECRETARIAT (FAX.NO.23012284, 23018638)** 

PS TO HON'BLE MINISTER FOR S & T AND EARTH SCIENCES (FAX

NO.23316745)

SECRETARY, MOES (FAX NO. 24629777)

H.Q. (INTEGRATED DEFENCE STAFF AND CDS) (FAX NO. 23005137/23005147)

**DIRECTOR GENERAL, DOORDARSHAN (23385843)** 

**DIRECTOR GENERAL, AIR (23421105, 23421219)** 

**PIB MOES (FAX NO. 23389042)** 

UNI (FAX NO. 23355841)

D.G. NATIONAL DISASTER RESPONSE FORCE (NDRF) (FAX NO. 26105912, 2436 3260)

**DIRECTOR, PUNCTUALITY, INDIAN RAILWAYS (FAX NO. 23388503)** 

ADMINISTRATOR, ANDAMAN & NICOBAR ISLANDS (FAX NO. 03192- 232656)

CHIEF SECRETARY, TAMIL NADU (FAX NO 044-25672304)

CHIEF SECRETARY, PUDUCHERRY (FAX NO 0413-2334145)

CHIEF SECRETARY, ANDHRA PRADESH (FAX NO. 0863-2441029, 08645-246600)

CHIEF SECRETARY, ODISHA (FAX NO. 0674-2536660)

CHIEF SECRETARY, WEST BENGAL (FAX NO. 033-22144328)

# Sub: Severe Cyclonic Storm 'ASANI' over Westcentral and adjoining South Bay of Bengal

The **Severe Cyclonic Storm 'Asani' (pronounced as Asani)** over Westcentral and adjoining South Bay of Bengal moved nearly northwestwards with a speed of 16 kmph during past 06 hours and lay centered at 1130 hours IST of today, the 09<sup>th</sup> May, over Westcentral Bay of Bengal near latitude 14.3°N and longitude 85.6°E, about 970 km northwest of Car Nicobar (Nicobar Islands), 820 km west-northwest of Port Blair (Andaman Islands), 450 km southeast of Visakhapatnam (Andhra Pradesh) and 610 km south of Puri (Odisha).

It is very likely to move northwestwards till 10<sup>th</sup> May and reach Westcentral and adjoining Northwest Bay of Bengal off North Andhra Pradesh & Odisha coasts. Thereafter, it is very likely to recurve north-northeastwards and move towards Northwest Bay of Bengal off Odisha coast. It is likely to weaken gradually into a Cyclonic Storm during next 24 hours.

Forecast track and intensity are given in the following table:

Date/Time(IST)	Position (Lat. <sup>0</sup> N/ long. <sup>0</sup> E)	Maximum sustained surface wind speed (Kmph)	Category of cyclonic disturbance
09.05.22/1130	14.3/85.6	100-110 gusting to 120	Severe Cyclonic Storm
09.05.22/1730	14.7/85.1	95-105 gusting to 115	Severe Cyclonic Storm
09.05.22/2330	15.0/84.7	90-100 gusting to 110	Severe Cyclonic Storm
10.05.22/0530	15.3/84.4	85-95 gusting to 105	Severe Cyclonic Storm
10.05.22/1130	15.8/84.2	80-90 gusting to 100	Cyclonic Storm
10.05.22/2330	16.9/84.4	70-80 gusting to 90	Cyclonic Storm
11.05.22/1130	17.7/85.1	60-70 gusting to 80	Cyclonic Storm
11.05.22/2330	18.4/85.8	50-60 gusting to 70	Deep Depression
12.05.22/1130	19.1/86.7	40-50 gusting to 60	Depression

#### **Warnings:**

#### (i) Rainfall (warning graphics enclosed)

9<sup>th</sup> May: Rainfall at a few places is very likely over coastal Andhra Pradesh.

10<sup>th</sup> May: Light to moderate rainfall at a few places with heavy to very heavy rainfall at isolated places is likely over coastal Andhra Pradesh and heavy rainfall at isolated places is likely over coastal Odisha from 10<sup>th</sup> evening.

11<sup>th</sup> May: Light to moderate rainfall at a few places with heavy to very heavy rainfall at isolated places is likely over north coastal Andhra Pradesh and heavy rainfall at isolated places is likely over coastal Odisha & adjoining coastal West Bengal.

**12<sup>th</sup> May:** Light to moderate rainfall likely at a few places with **heavy rainfall** at isolated places is likely over coastal areas of Odisha and West Bengal.

#### (ii) Wind warning

- ▶ 9<sup>th</sup> May: Gale wind, speed reaching 100-110 kmph gusting to 120 kmph prevailing over Westcentral and adjoining South Bay of Bengal.
- ➤ 10<sup>th</sup> May: Gale wind speed reaching 85-95 kmph gusting to 105 kmph is likely to prevail around the system center over Westcentral Bay of Bengal from morning. It would gradually decrease becoming 70-80 kmph gusting to 90 kmph over Westcentral and adjoining Northwest Bay of Bengal by midnight. Squally wind speed reaching 40-50 kmph gusting to 60 kmph is likely along and off north Andhra Pradesh coast.
- ➤ 11<sup>th</sup> May: Gale wind speed reaching 65-75 kmph gusting to 85 kmph is likely to prevail over Westcentral and adjoining northwest Bay of Bengal from morning. It would gradually decrease becoming 50-60 kmph gusting to 70 kmph over northwest and adjoining Westcentral Bay of Bengal. Squally wind speed reaching 40-50 kmph gusting to 60 kmph is likely along and off north Andhra Pradesh and Odisha coasts.
- ➤ 12<sup>th</sup> May: Squally wind speed reaching 45-55 kmph gusting to 65 kmph is likely to prevail over northwest Bay of Bengal. It would gradually decrease becoming 40-50 kmph gusting to 60 kmph from noon. Squally wind speed reaching 40-50 kmph gusting to 60 kmph is likely along and off Odisha and West Bengal coasts.

#### (iii) Sea condition

- 9<sup>th</sup> May: Very High Sea condition is likely to prevail over Westcentral and adjoining South Bay of Bengal.
- **10**<sup>th</sup> **May:** Sea condition is likely to be Very High over Westcentral Bay of Bengal and becoming high from afternoon.

- 11<sup>th</sup> May: Sea condition is likely to become high over Northwest and adjoining Westcentral Bay of Bengal.
- **12<sup>th</sup> May:** Sea condition is likely to become very rough to rough over Northwest Bay of Bengal and improve thereafter.

#### (iv) Fishermen Warning (Graphics enclosed)

- Total suspension of fishing operations over westcentral Bay of Bengal during 9<sup>th</sup> to 11<sup>th</sup> and over northwest Bay of Bengal 10 to 12<sup>th</sup> May.
- Fishermen are advised not to venture into Westcentral and adjoining South Bay of Bengal on 9<sup>th</sup> May, into westcentral Bay of Bengal on 9<sup>th</sup> to11<sup>th</sup> and into Northwest Bay of Bengal during 10<sup>th</sup> to 12<sup>th</sup> May.
- Fishermen out at sea are advised to return to coast.

The system is under continuous surveillance and the next bulletin will be issued at 1730 hours IST of today, the 09<sup>th</sup> May, 2022.

(Ananda Kumar Das) Scientist-E, RSMC, New Delhi


Copy to: ACWC Kolkata/ ACWC Chennai/ CWC Bhubaneswarr/CWC Vishakhapatnam/MO Port Blair

*LEGEND*: **Heavy Rainfall**: 64.5 to 115.5mm, **Very Heavy Rainfall**: 115.6 to 204.4mm **Most Places**: more than 76% of total stations, **Isolated Places**: Less than 25% of total

SAT : INSAT-3D IMG IMG\_TIR1\_TEMP 10.8 um 09-05-2022/(0830 to 0856) GMT 09-05-2022/(1400 to 1426) IST

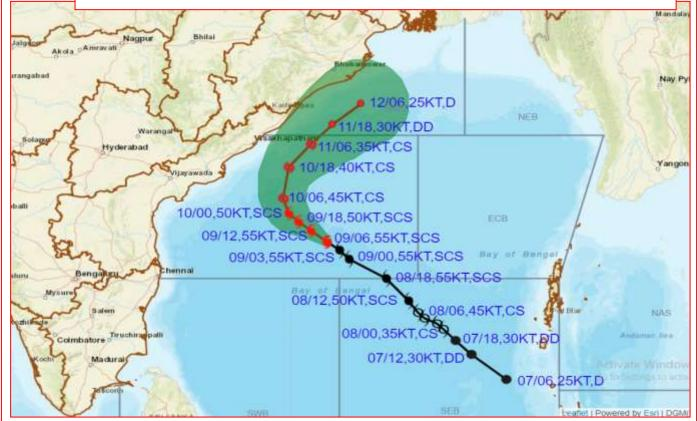


L1C Mercator





FORECAST TRACK AND INTENSITY OF SEVERE CYCLONIC STORM 'ASANI' ALONGWITH CONE OF UNCERTAINTY OVER WESTCENTRAL AND ADJOINING SOUTH BAY OF BENGAL BASED ON 0600 UTC OF 9<sup>TH</sup> MAY 2022



DATE/TIME IN UTC
IST=UTC + 0530
L: LOW PRESSURE AREA
WML: WELL MARKED LOW PRESSURE AREA
D: DEPRESSION (17-27 KT)
DD: DEEP DEPRESSION (28-33 KT)
CS: CYCLONIC STORM (34-47 KT)
SCS: SEVERE CYCLONIC STORM (48-63KT)
VSCS: VERY SEVERE CYCLONIC STORM (64-89 KT)

ESCS: EXTREMELY SEVERE CYCLONIC STORM (90-119 KT)

SuCS: SUPER CYCLONIC STORM (≥20 KT)

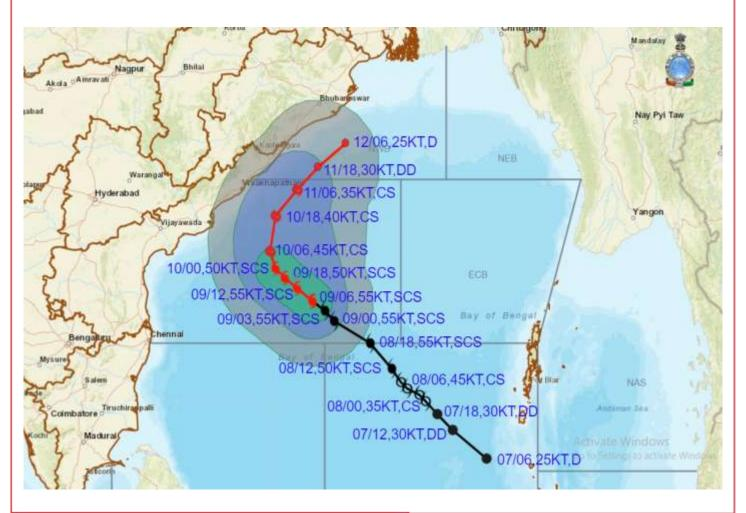
		LESS THAN 34 KT
	9	34-47 KT
	9	≥ 48 KT
		OBSERVED TRACK
		FORECAST TRACK
'		CONE OF UNCERTAINTY

STATIONS	DISTANCE(KM) AND DIRECTION FROM STATIONS			
STATIONS	10.05.22/0600	11.05.22/0600	12.05.22/0600	
CAR NICOBAR	1200,NW	1270,NW	1280,NNW	
PORT BLAIR	1030,WNW	1050,NW	1040,NW	
VISHAKHAPATNAM	230,SSE	200,E	390,ENE	
PURI	470,SSW	240,SSW	120,SE	

				Forecast distance (	km) and direction of the o	entre from nearest 5 coasta	stations	
Forecast Date and Time	Lead Period	Lat	Lon	Station 1	Station 2	Station 3	Station 4	Station 5
09.05.22/0600	0	14.8	85.6	VISHAKHAPATNAM (453,55E)	KAKINADA (466,5E)	TUNI (471,5E)	KALINGAPATAM (476,55E)	NARSAPUR (481,ESE)
10.05.22/0600	24	15.8	84.2	VISHAKHAPATNAM (294,55E)	KAKINADA (246,ESE)	TUNI (246,5E)	NARSAPUR (276,ESE)	KALINGAPATAM (282,5
11.05.22/0600	46	17,7	85.1	KALINGAPATAM (124,5E)	GOPALPUR (176,5)	VISHAKHAPATNAM (191,E)	PURI (246,55W)	TUNI (279,E)
12.05.22/0600	72	19.1	86.7	PURI (121,5E)	PARADIP (CWR) (134,5)	BHUBANESHWAR (157,SE)	CUTTACK (172,55E)	CHANDBALI (187,5)



FORECAST TRACK AND INTENSITY ALONGWITH **QUADRANT WIND** DISTRIBUTION SEVERE CYCLONIC STORM 'ASANI' OVER WESTCENTRAL AND ADJOINIG SOUTH BAY OF BENGAL BASED ON 0600 UTC OF 9TH MAY 2022



DATE/TIME IN UTC IST=UTC + 0530

L: LOW PRESSURE AREA

WML: WELL MARKED LOW PRESSURE AREA

D: DEPRESSION (17-27 KT)

DD: DEEP DEPRESSION (28-33 KT) CS: CYCLONIC STORM (34.47 KT) SCS: SEVERE CYCLONIC STORM (48.63KT)

VSCS: VERY SEVERE CYCLONIC STORM (64-89 KT) ESCS: EXTREMELY SEVERE CYCLONIC STORM (90-119 KT)

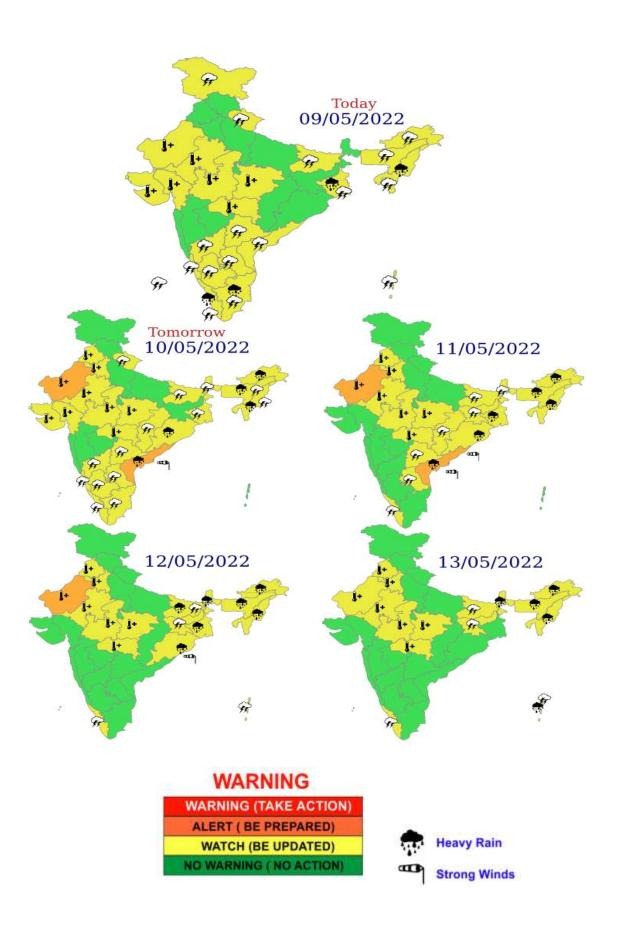
SuCS: SUPER CYCLONIC STORM (≥20 KT)

LESS THAN 34 KT 34-47 KT ≥ 48 KT OBSERVED TRACK FORECAST TRACK CONE OF UNCERTAINTY AREA OF MAXIMUM SUSTAINED WIND SPEED: 28-33 KT (52-61 KMPH)

34-49 KT (62-91 KMPH) 50-63 KT (92-117 KMPH) ≥ 64 KT (≥118 KMPH)

IMPACT OVER THE SEA				
MSW (knot/kmph)	Impact	Action		
28-33 (52-61)	Very rough seas	Total suspension of fishing operations		
34-49 (62-91)	High to very high seas	Total suspension of fishing operations		
50-63 (92-117)	Very high seas	Total suspension of fishing operations		
≥ 64 (≥118)	Phenomenal	Total suspension of fishing operations		

### **Heavy rainfall warning Graphics**



#### **FISHERMAN WARNING GRAPHICS**

## INDIA METEOROLOGICAL DEPARTMENT FISHERMAN WARNING FOR BAY OF BENGAL AND ARABIAN SEA

